

#### Northwest Corridor Express Lanes Update

Joe Carpenter, P.E. Division Director of P3

Committee of the Whole February 14, 2018





#### **Presentation Overview**

- Northwest Corridor Express Lanes Overview
- Project Progress
- Access Points
- Incident Management and Emergency Response
- Next Steps



## Northwest Corridor Express Lanes Overview



#### Northwest Corridor Construction Status

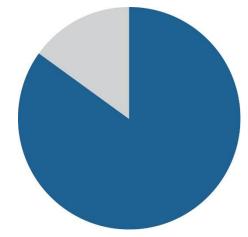


Map is not to scale

Opening to traffic



#### 90% Complete






#### Northwest Corridor Express Lanes

29.7

Miles of newly constructed roadway



A Peach Pass is needed to use the Express Lanes



Reversible lanes



#### **NWC Express Lanes Benefits**



Provides more <u>choices</u> and reliable trip times



Improves infrastructure



Reduces barriers separating workers from employment centers



Sustains or advances national or regional economic growth



Improves interactions between roadway users



Eliminates bottlenecks



## Regional Transit Wins with Georgia Express Lanes



Increased trip reliability



No additional cost to transit providers and riders



24% of *Xpress* bus trips currently utilize Express Lanes



173 current daily bus trips



3,200+ current daily passengers



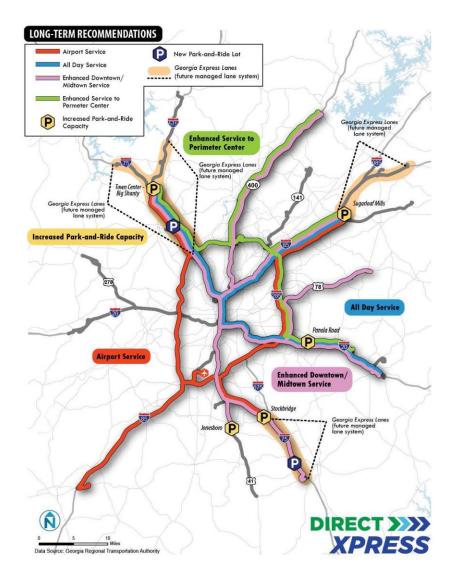
# Regional Transit Wins with Georgia Express Lanes

Current and future Park-and-Ride locations connect to Georgia Express Lanes and boost transit opportunities.





#### Xpress Horizon Service Plan



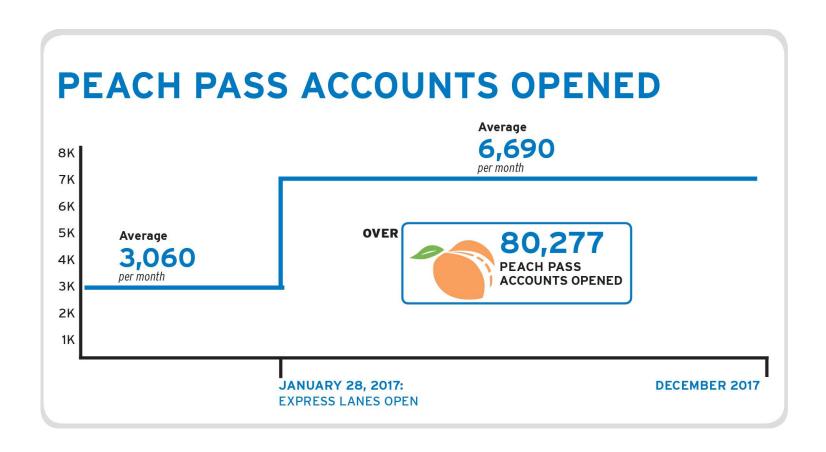


#### I-75 South Metro Express Lanes Success





#### I-75 South Metro Express Lanes Success









#### **Groundbreaking October 2014**





### Northwest Corridor Construction – On Schedule

#### 39 Bridges:



- 36 complete
- 3 under construction
- 96% (210 of 219) bridge deck spans complete

#### 68 Retaining Walls:



- 62 complete
- 6 under construction




#### I-285/I-75 Interchange








#### I-75/I-575 Interchange








#### I-75 at Windy Hill Road







#### I-75 Bridge over Delk Road



**July 2016** 



January 2018



#### **Express Lanes over I-75 Southbound**



January 2017



January 2018




#### Bridge Deck at I-75/I-285 Interchange





#### Paving Work at I-75 near Allgood Road





#### I-75 N towards Akers Mill Road









#### **Northwest Corridor Access Points**








#### Express Lanes Access – I-75 South Metro





#### Dedicated Access - Big Shanty Road







#### Dedicated Access – Big Shanty Road







#### Dedicated Access - Hickory Grove Road







#### Slip Ramp Access – I-575





#### Express Lanes Gates – I-75 South Metro





# Incident Management and Emergency Response



#### **Emergency Access Gates**





#### Incident Response: Training Underway














#### **Transportation Management Center**





## Preparations for Operations and Pricing



#### **Coordination with Stakeholders**



































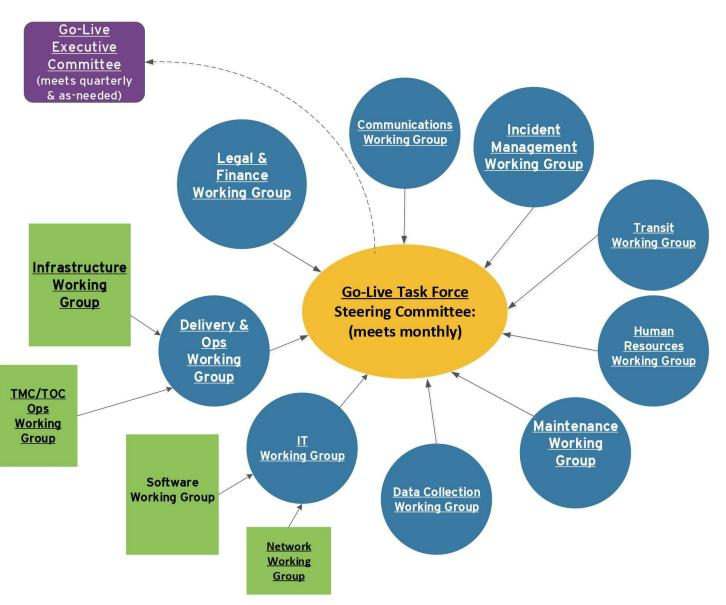








#### "Go Live" Committee





#### **ITS Systems Installation**







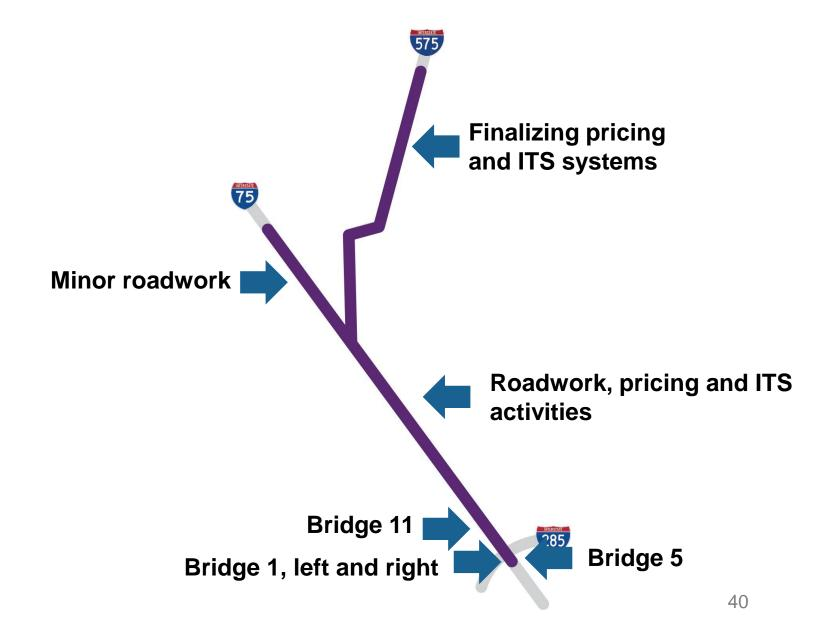




### Next Steps



### **Upcoming Activities**





### Questions



#### **Program Contact and Information**

Joe Carpenter, P.E. Division Director of P3

Project Information <a href="https://www.dot.ga.gov/DS/GEL/NWC">www.dot.ga.gov/DS/GEL/NWC</a>

